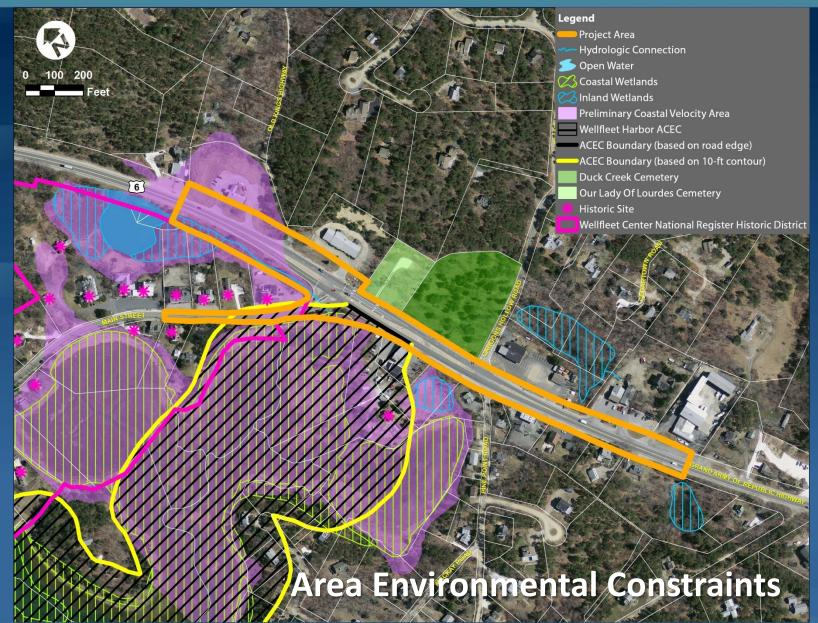
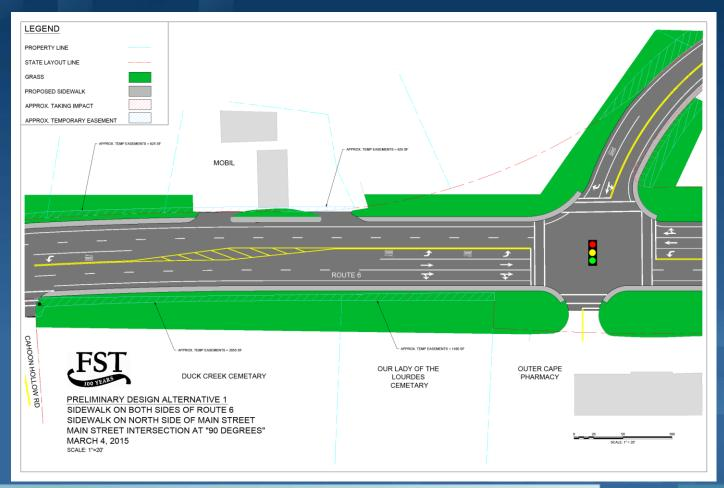
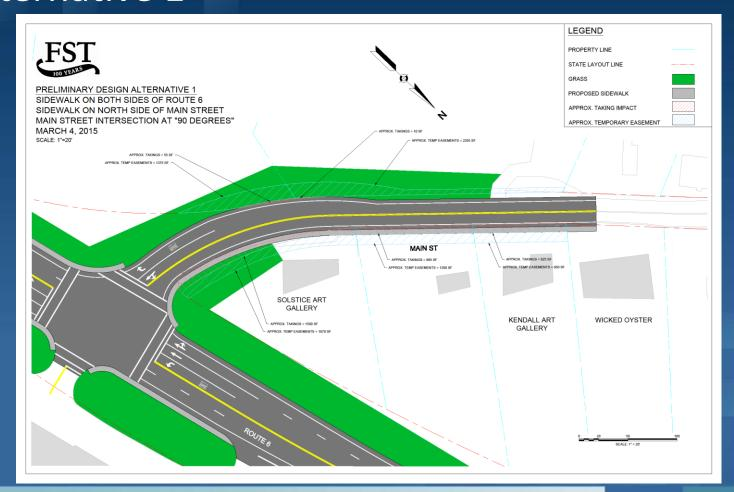
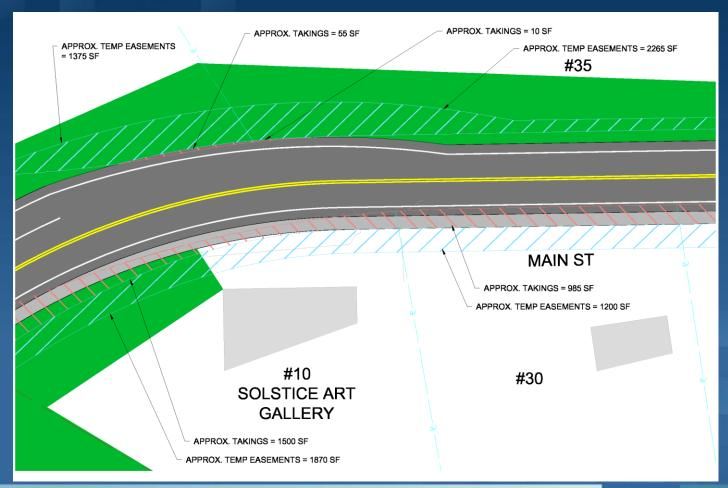
FAY, SPOFFORD & THORNDIKE FST



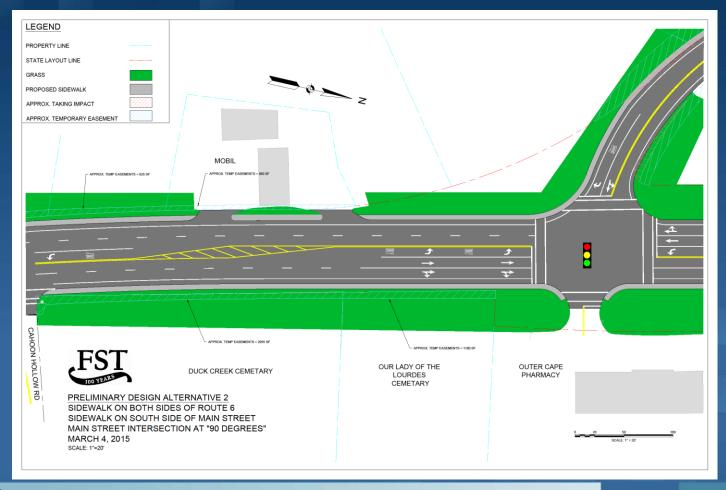
- Alternative 1
 - 6 foot sidewalks on both sides of Route 6.
 - 5 foot on-street bike accommodation on Route 6 (shoulders)
 - 4 foot shoulders on Main Street
 - 6 foot sidewalk on Main Street (north side only)

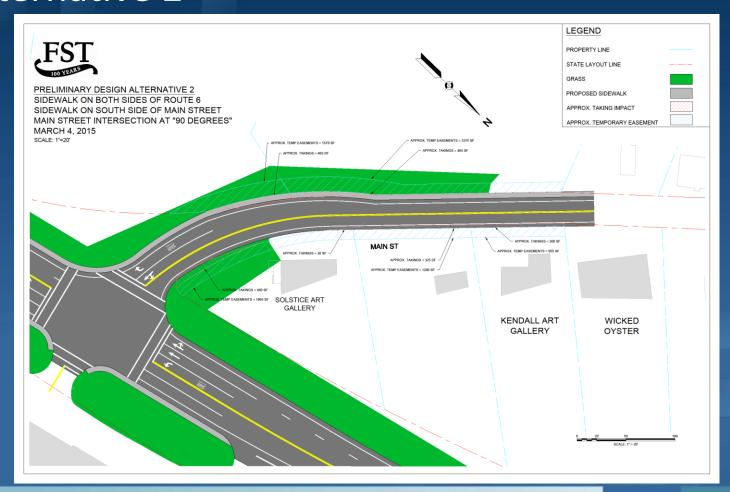


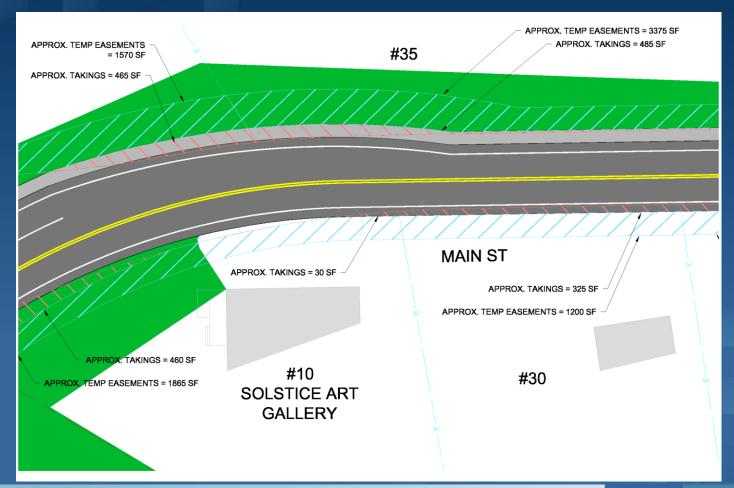




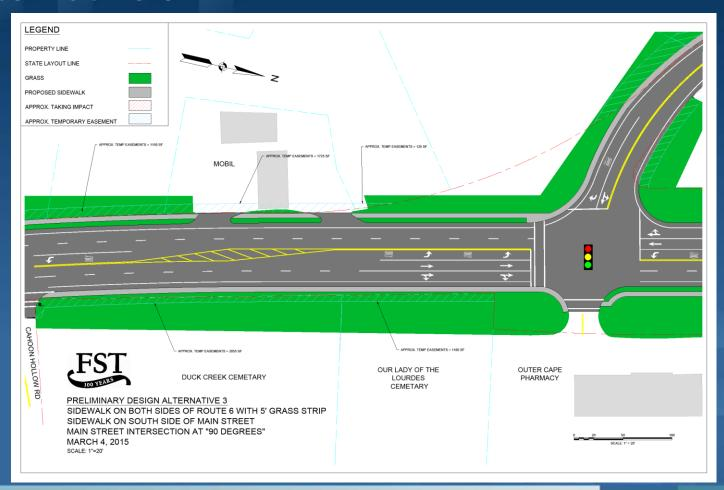
- Alternative 2
 - 6 foot sidewalks on both sides of Route 6.
 - 5 foot on-street bike accommodation on Route 6 (shoulders)
 - 4 foot shoulders on Main Street
 - 6 foot sidewalk on Main Street (south side only)

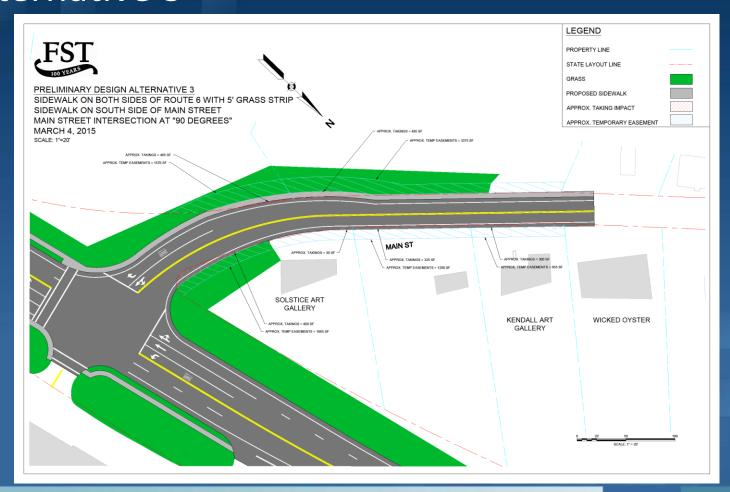




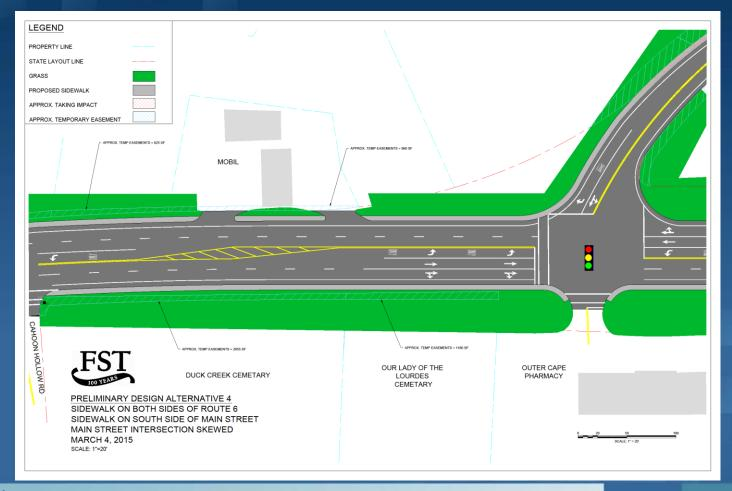


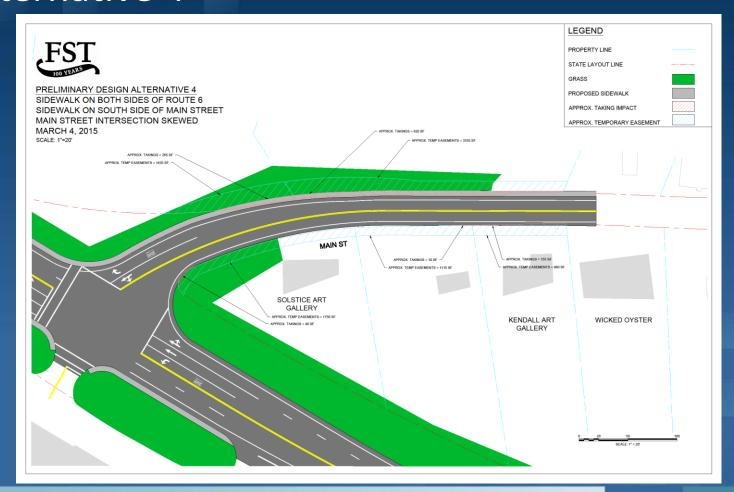
- Alternative 3
 - 6 foot sidewalks on both sides of Route 6.
 - 5 foot grass strip between sidewalk and roadway
 - 5 foot on-street bike accommodation on Route 6 (shoulders)
 - 4 foot shoulders on Main Street
 - 6 foot sidewalk on Main Street (south side only)





- Alternative 4
 - 6 foot sidewalks on both sides of Route 6.
 - 5 foot on-street bike accommodation on Route 6 (shoulders)
 - 4 foot shoulders on Main Street
 - 6 foot sidewalk on Main Street (south side only)
 - Main Street intersects Route 6 at skew angle





Concept Impacts

Alternative	Properties Impacted	Temporary Easements	Permanent Takings
Alternative 1 (Sidewalk on North Side)	15 Properties	16,000 SF	3,375 SF
Alternative 2 (Sidewalk on South Side)	15 Properties	16,450 SF	2,065 SF
Alternative 3 (Grass Strip on Rte 6 & Sidewalk on South Side)	17 Properties	19,775 SF	2,065 SF
Alternative 4 (Sidewalk on South Side, Main Street Intersects at Skew Angle)	15 Properties	16,300 SF	1,400 SF